



50

CCSF HAZUS Analysis Office of the City Administrator **Capital Planning Program**

From 2011-2013, the Capital Planning Program, in collaboration with the Dept. of Public Works, Real Estate Dept., Dept. of Building Inspection, Dept. of Emergency Management, Risk Management, and Controller's Office, conducted a seismic review study on high priority General Fund facilities. The results help prioritize seismic improvements to reduce post-disaster recovery costs for the City.

HAZUS BENEFITS

- Improves capital planning
 - Identify where further seismic analysis is needed
 - Prioritize capital projects
- Guides important emergency response planning decisions
 - Inform emergency response actions plans
 - Increase ability to track changes in vulnerability over time
- Provides loss estimates for grant applications
 - Pre-disaster mitigation
 - Post-disaster recovery

CCSF STUDY DETAILS

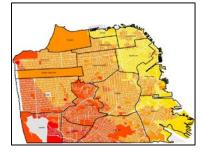
Analyzed 214 high-priority, General Fund buildings

- Prioritized emergency response and vulnerable buildings
- Highest priority buildings are primary department operation centers (DOCs), emergency shelter locations, and emergency response centers
- Modeled four earthquake scenarios and estimated the impact on each building
- Significant driving factors include building design level, building occupancy, building exposure value, and liquefaction potential

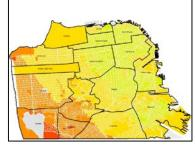
LIQUEFACTION SUSCEPTIBILITY

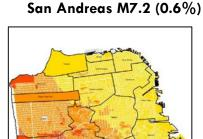
EARTHQUAKE SCENARIOS (with USGS 30 year probability)

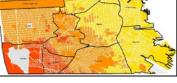
San Andreas M7.9 (3.8%)



San Andreas M6.5 (N/A)

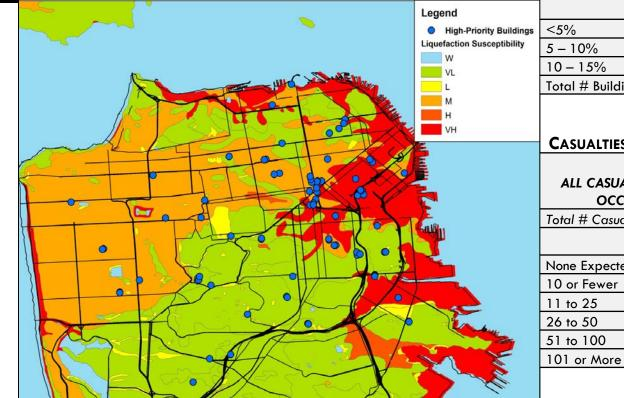






Hayward M6.9 (9.9%)





ALL LOSSES IN \$ MILLION Structural Damage Non-Structural Damage Total Building Damage Content Damage **Operational Losses; Rent, Relocation & Lost Income Total Economic Impact BUILDING DAMAGE** Mean building damage (% of building value) # Green Tagged # Yellow Tagged # Red Tagged Total # Buildings Total # Buildings ALL CASUALTIES AT PEAK OCCUPANCY Total # Casualties Total # Casualtie None Expected 10 or Fewer

ECONOMIC IMPACT

RESULTS

-				
		San	San	San
	Hayward	Andreas	Andreas	Andreas
	M6.9	M6.5	M7.2	M7.9
	85.2	111.4	183.0	313.3
	306.8	440.6	727.9	1,324.7
	392.0	552.0	911.0	1,638.0
	80.9	217.9	295.1	447.6
	94.3	119.8	197.5	318.3
	567.1	889.6	1,403.6	2,403.9

Hayward M6.9	San Andreas M6.5	San Andreas M7.2	San Andreas M7.9
8%	11%	19%	33%

Occupancy Tagging (Number of Buildings in Each Category):

_				
	179	167	123	69
	24	36	73	67
	11	11	18	78
	214	214	214	214

Collapse Probabilities (Number of Buildings in Each Category):

210	210	198	142
4	4	16	61
0	0	0	11
214	214	214	214

	Hayward M6.9	San Andreas M6.5	San Andreas M7.2	San Andreas M7.9	
	550	1060	1700	3110	
es (Number of Buildings in Each Category)					

151	130	102	64
48	66	88	107
11	11	11	22
3	3	4	9
0	0	4	3
1	4	5	9

RESULTS (CONTINUED)

HIGH IMPACT BUILDINGS High impact buildings are those that were identified as having significant financial impact to the city or a high number of casualties in specific earthquake scenarios. Below are the results for the greatest magnitude earthquake scenario.

San Andreas M7.9					
Economic Impact >\$50M	Operational Losses >\$5M	Red-Tagged >70% Damage	Probability of Collapse >10%	Casualties >100	Casualty Rate >10%
NDM	ADM	ADM	ADM	ADM	ADM
South Van Ness	1 South Van Ness	Animal Care and Control Facility	Animal Care and Control Facility	Bill Graham Civic Auditorium	Animal Care and Control Facility
Ill of Justice	Hall of Justice	Produce Building-South	Produce Building-South	Hall of Justice	Produce Building-South
oscone West	Moscone Center (South)	Produce Market-North Building L	ART	Moscone Center (South)	Produce Market-North Building L
РН	Moscone North	Produce Market-North Building N	African American Art and Culture Center	Moscone North	Produce Market-North Building N
GH - Building 100	Moscone West	Produce Market-Pub Dock 1 middle	DPH	Moscone West	Produce Market-Pub Dock 2 middle
GH - Building 5 (Main Hospital)	ррн	Produce Market-Pub Dock 2 middle	Tom Waddell Clinic	FAM	Produce Market-Pub Dock 3a middle
GH - Building 80	Laguna Honda Main Hospital (H Wing)	Produce Market-Pub Dock 3a middle	DPW	de Young Museum	Produce Market-South Building K
M	SFGH - Building 100	Produce Market-South Building K	DPW - Carport 1-D	REC	Produce Market-South Building M
Young Museum	SFGH - Building 5 (Main Hospital)	Produce Market-South Building M	DPW - Carport 4-G,H,J	Kezar Pavilion	ART
AR	SFGH - Building 80	ART	Power House	SCI	African American Art and Culture Center
		African American Art and Culture Center			DPH
ivies Symphony Hall	SFGH - Building 9		FIR	Academy of Sciences	
ar Memorial Opera House	SFGH - Building 90	DPH	Fire Chiefs Residence	WAR	Health Center Three (Silver Ave)
ar Memorial Veterans Building (Pre-upgr	SFGH - Mental Health Building	DPH Central Office (101 Grove)	Fire Station #8	War Memorial Veterans Building (Pre-upgr	Maxine Hall Health Center
	HSA 170 Otis	Maxine Hall Health Center Tom Waddell Clinic	SFFD Equipment Unit Headquarters REC		SFGH - Building 10 (COR.10-1B) SFGH - Building 1A
	WAR		Corp. Yard (Paint/Carpenter Shop)		
		DPW	Corp. Fara (Paint/Carpenter Shop)		SFGH - Building 1B
	War Memorial Veterans Building (Pre-upgr	DPW - Carport 1-D			SFGH - Building 1C
		DPW - Carport 4-G,H,J	-		SFGH - Building 20 (COR. 20-10)
		Power House FIR			SFGH - Building 30 (COR. 30-40)
		Fix Fire Chiefs Residence			SFGH - Building 4
		Fire Station #23			SFGH - Building 40 (COR. 40-9) Tom Waddell Clinic
		Fire Station #25	-		FIR
		Fire Station #34			Ashbury Street Tank & Tank House
		Fire Station #6			Fire Chiefs Residence
		Fire Station #8			Fire Station #16
		Pump Station #2 (Fort Mason)			Fire Station #23
		SFFD Equipment Unit Headquarters			Fire Station #24
		POL			Fire Station #25
		Park Police Station REC			Fire Station #39 Fire Station #44
		Corp. Yard (Paint/Carpenter Shop)			Fire Station #8
			-		
		Corp. Yard (Warehouse)			Pump Station #2 (Fort Mason)
		Kezar Pavilion Park Senior Center	-1		SFFD Equipment Unit Headquarters POL
		WAR			Park Police Station
		War Memorial Veterans Building (Pre-upgr			Richmond Police Station
			_		REC
					Corp. Yard (Paint/Carpenter Shop)
					Corp. Yard (Warehouse)
					Kezar Pavilion
					Park Senior Center